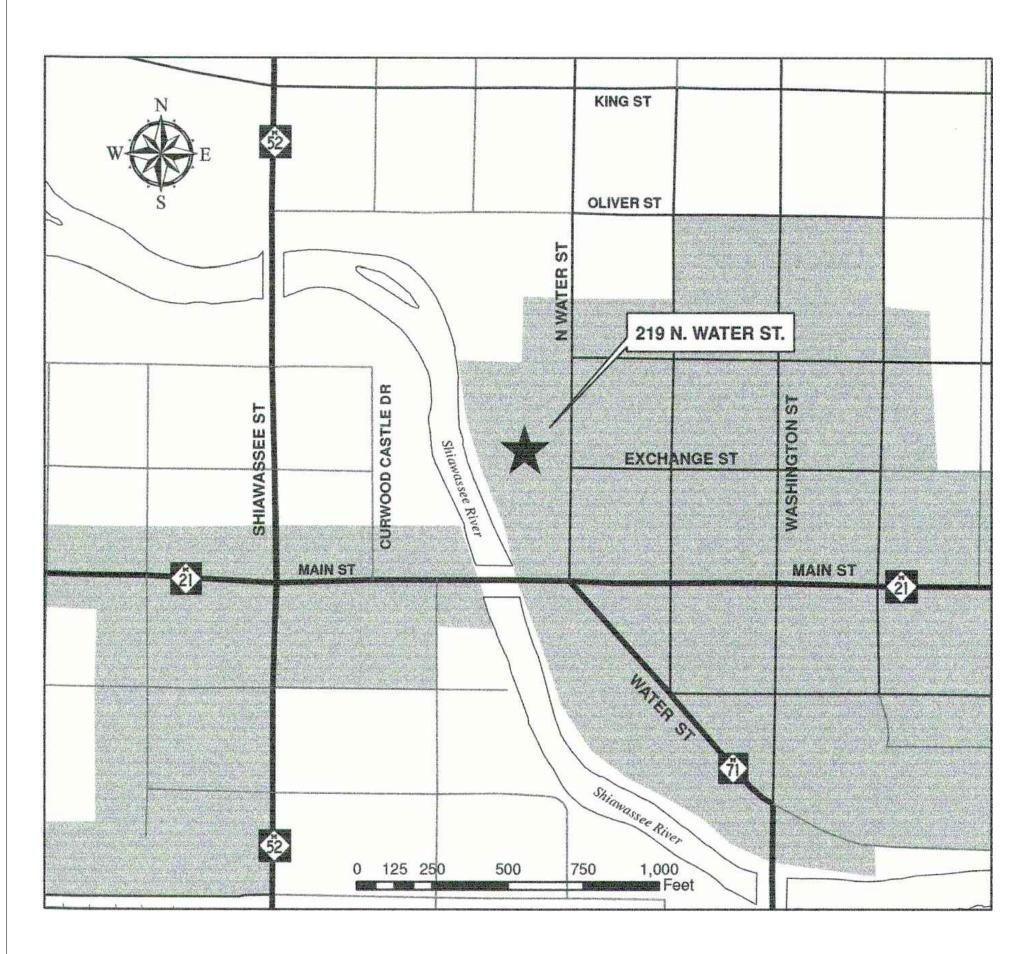
City of Owosso James S. Miner Launch Project

SHEET LIST

- COVER SHEET
- EXISTING ELEVATIONS PLAN VIEW
- CONSTRUCTION PLAN VIEW
- DETAIL SHEET 4

LOCATION MAP




Shiawassee County, Michigan

VIEW NORTHEASTERLY:



VIEW TO THE EAST:



VICINITY MAP			CITY OF OWOSSO, MICHIGAN ENGINEERING DIVISION	DEPT. OF PUBLIC SERVICE	
UTILITY INFORMATION THE EXISTING UTILITIES SHOWN ON THE FOLLOWING DRAWINGS HAVE BEEN LOCATED FROM UTILITY RECORD DRAWINGS. ACTUAL UTILITY LOCATIONS MAY VARY FROM WHAT IS SHOWN. ALL UTILITIES TO BE FIELD VERIFIED BY UTILITY OWNER PRIOR TO CONSTRUCTION. CABLE TV: CHARTER COMMUNICATIONS ATTN. MARK KELLY 1480 S. VALLEY CENTER DRIVE BAY CITY, MI 48706 PHONE: (989) 233–9404 EMAIL: MARK.KELLY@CHARTERCOM.COM <u>TELEPHONE:</u> FRONTIER COMMUNICATIONS CORP. ATTN. MARK STEVENS 1943 W. M–21 OWOSSO, MI 48867 PHONE: (989) 723–0373 EMAIL: MARK.STEVENS@FTR.COM <u>INTERNET:</u> DAYSTARR COMMUNICATIONS ATTN. BRENT KLEIN 307 N. BALL STREET	DATE BY		1/20/22 CW		
OWOSSO, MI 48867 PHONE: (989) 720-6060 EMAIL: BRENT.KLEIN@DAYSTARRFIBER.NET SANITARY SEWER AND WATER: CITY OF OWOSSO ATTN. RYAN SUCHANEK 301 W. MAIN ST CITY HALL OWOSSO, MI 48867 PHONE: (989) 725-0550 EMAIL: RYAN.SUCHANEK@CI.OWOSSO.MI.US WALKWAY AND LIGHTS: CITY OF OWOSSO ATTN. CLAYTON WEHNER 301 W. MAIN ST CITY HALL OWOSSO, MI 48867 PHONE: (989) 725-0551 EMAIL: CLAYTON.WEHNER@CI.OWOSSO.MI.US ELECTRIC: CONSUMERS ENERGY ATTN. TRACY MAHAR 1801 W. MAIN STREET OWOSSO, MI 48867	NO. REVISIONS	6 EGLE PERMIT SUBMITTAL REVISION	7 ISSUED FOR BID		
PHONE: (989) 729–3250 EMAIL: TMMAHAR@CMSENERGY.COM GAS: CONSUMERS ENERGY ATTN. ADAM BERTRAM 530 W. WILLOW ST. LANSING, MI 48906 PHONE: (517) 374–2375 EMAIL: ADAM.BERTRAM@CMSENERGY.COM SOIL EROSION AND SEDIMENTATION CONTROL SHIAWASSEE COUNTY HEALTH DEPARTMENT ATN: STEVE ALWORDEN 201 N. SHIAWASSEE STREET CORUNNA, MI 48817 PHONE: (989) 743–2289 EMAIL: SALWORDEN@SHIAWASSEECHD.NET	BENCH MARK DATA	ELEV. DESCRIPTION			
		JAMES S. MINER LAUNCH PROJECT	COVER SHEET		AUGUST, 2022 PPO IECT NO



CRUSHED LIMESTONE LANDING PAD 8" THICK (1.5 CYD) BY OTHERS

PLACE 75' OF SILT FENCE ALONG EDGE OF RIVER

> NINE 2' X 12' CONC. PANELS **BY OTHERS**

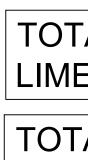
PLACE 100 SYD (75' X 12') OF NATURAL STONE HEAVY RIPRAP (~45 CYD) ON SLOPE BETWEEN RIVER AND AGGREGATE PATH

20' X 5' 23A CRUSHED LIMESTONE WALKWAY 8" THICK (2.5 CYD) BY OTHERS

20' X 10' 23A CRUSHED LIMESTONE KAYAK STORAGE AREA 8" THICK (5 CYD) BY OTHERS.

4' X 2' CONC. PAD 8" THICK FOR KAYAK RACK BY OTHERS

EW = EDGE OF SIDEWALK EP = EDGE OF AGGREGATE PATH OR PAD





TOTAL 23A CRUSHED LIMESTONE BY OTHERS: 9 CYD

TOTAL RIPRAP: 67 CYD

RESTORE TURF ALONG THE PERIMETER OF THE EXCAVATION AS DIRECTED BY THE ENGINEER. COST INCLUDED IN OTHER PAY ITEMS.

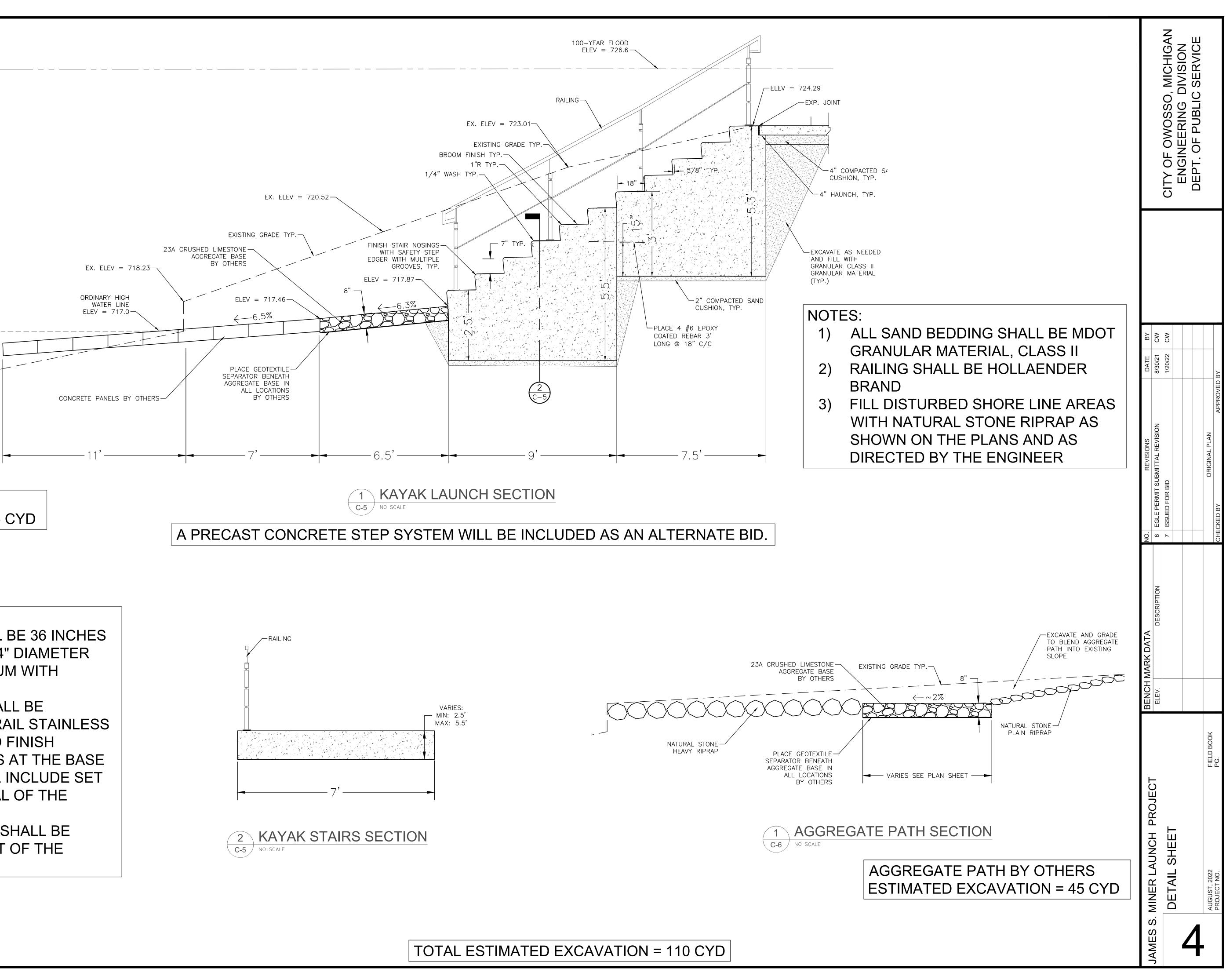
RESTORE TURF USING ANCHORED MULCH BLANKET. COST INCLUDED

RESTORE TURF USING ANCHORED MULCH BLANKET. COST INCLUDED

CONSTRU	JCTION (QUANTITIES - THIS SHEET
QUANTITY	UNIT	WORK ITEM
75	Ft	Erosion Control, Silt Fence
65	Cyd	Excavation, Earth
45	Syd	Sidewalk, Rem
405	Sft	Sidewalk, Conc, 6 inch
1	LSUM	Concrete Stairway
100	Syd	Riprap, Plain
100	Syd	Riprap, Heavy

		BENCH MARK DATA	ТА	NO. REVISIONS	DATE	Έ BY	
		ELEV.	DESCRIPTION	6 EGLE PERMIT SUBMITTAL REVISION	8/30/21	21 CW	
				7 ISSUED FOR BID	1/20/	1/20/22 CW	CITY OF OWOSSO, MICHIGAN
3							DEPT. OF PUBLIC SERVICE
	AUGUST, 2022 FIELD BOOK			ORIGINAL PLAN			
	PROJECT NO. PG.			CHECKED BY	APPROVED BY		

9 B



KAYAK LAUNCH ESTIMATED EXCAVATION = 65 CYD

RAILING NOTES:

- RAILING HEIGHT SHALL BE 36 INCHES 1)
- RAILING SHALL BE 1-1/4" DIAMETER 2) SCHEDULE 40 ALUMINUM WITH ANODIZED FINISH
- ALL CONNECTORS SHALL BE 3) HOLLAENDER SPEED-RAIL STAINLESS STEEL WITH ANODIZED FINISH
- 4) FLANGE CONNECTIONS AT THE BASE OF THE RAILING SHALL INCLUDE SET SCREWS FOR REMOVAL OF THE RAILING SYSTEM
- THE COST OF RAILING SHALL BE 5) INCLUDED IN THE COST OF THE **CONCRETE STAIRWAY**

